Public Document Pack





Folkestone & Hythe District and Parish Councils' Joint Committee

| Held at: | Council Chamber, Civic Centre, Folkestone | | |
|-----------------------|---|--|--|
| Date | Thursday, 18 July 2019 | | |
| Present | Councillors Graham Allison, Frank Hobbs, Mrs Jennifer Hollingsbee, Christopher Mason and Terence Mullard | | |
| Apologies for Absence | Councillors Emily Arnold-Newing, Dudas, Neil Matthews, Martin Sweeney and Thomas | | |
| Officers Present: | Andy Blaszkowicz (Assistant Director), Kate Clark (Committee Services Officer), Gavin Edwards (Policy and Improvements Officer) and Julia Wallace (Masterplanning Project Manager) | | |
| Others Present: | Councillor Laura Davison | | |

1. Appointment of chairman

Councillor Mrs Jenny Hollingsbee was appointed Chairman for the meeting.

Councillor Frank Hobbs advised members that Councillor John Heasman had sadly passed away recently. He was a member of this committee and a long standing member of the Kent Association of Local Councils Funeral details were given to members.

2. **Declarations of interest**

Councillor Mrs Jenny Hollingsbee made a voluntary announcement with regard to the proposed Otterpool Park development. She owns two properties near the boundary of this development.

3. Minutes

The minutes of the meeting held on 14 March 2019 were submitted, approved and signed by the Chairman.

4. Brexit and Operation Brock update

Mr Andy Blaszkowicz, Assistant Director, presented information with regard to Brexit and Operation Brock which was a recap from the last meeting. His presentation is attached to these minutes.

Members asked if Port of Calais, France has a similar operation in place, however, it was noted that Calais has far more capacity for lorry holding than Dover. The Department for Transport and Highways England are in close discussions with the appropriate bodies in France.

Operation Fennel / Brock is the main traffic management plan for Kent in a nodeal scenario. FHDC main focus in a no-deal scenario is to keep providing essential services to our residents and provide assistance to other agencies where required.

5. **Otterpool Update**

Mr James Farrar, Case Officer, Local Planning Authority for Otterpool presented information to members. The presentation is attached to these minutes.

Members comments included the following:

Health provision. The timing of health infrastructure is important. Health hubs will be planned, such as the example of Whitstable, offering a wide range of services including minor surgeries which can benefit the whole district.

Schools: The timing and delivery of the first primary school is also important. It is important this is provided early and the development is not underprovided.

Transport links: Questions were raised regarding the phasing and traffic impacts, particularly for Sellindge residents. Officers said that discussions are ongoing in relation to phasing and further traffic modelling work is also ongoing.

Parish/Town Councils: It is probable that Otterpool Park will create a Town Council which may affect nearby Parish Councils. As this is a long-term project this needs to be kept under review.

Mrs Julia Wallace, Masterplanning, Urban Design and Viability Manager said further technical and masterplanning work will be brought forward to feed into the Tier 1 outline stage; comments and feedback are always welcome from either Parish/Town Councils or the public as the work progresses into further detail.

6. **Cabinet members and their portfolios**

Members noted and received the information attached to the agenda.

BREXIT

OPERATION FENNEL / BROCK UPDATE

/inute Item 4

Folkestone

Brexit – preparing for 'no deal'

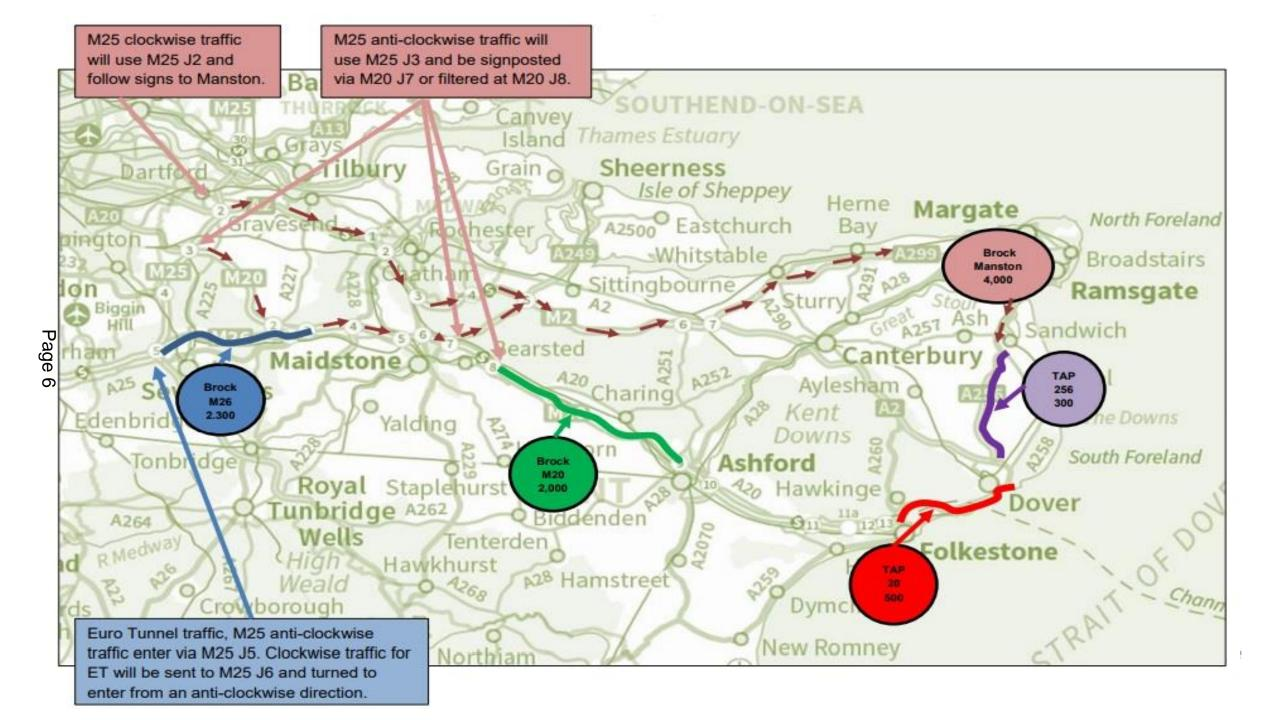
- 31.10.19 at 23.00hrs
- Assumptions
 - Significant increase in immigration checks
 - Large volumes of traffic
 - 3 6 months of disruption
- Regular multi-agency meetings are being held to prepare for the worst – Kent Resilience Forum (KRF)
- FHDC response
 - Mapping where staff live to identify potential issues
 - Attendance at Strategic and Tactical meetings
 - Identifying critical/statutory services
 - Command and Control Training



Op Fennel

- Op Fennel is a multi-agency response to adverse volumes of freight and tourist traffic that are unable to leave the Country via the Port of Dover and/or the Channel Tunnel.
- Op Fennel is a multi-agency plan that sets out the operational methods to accommodate delayed vehicles.
- methods to accommodate delayed vehicles
 There are a number of stages to Op Fennel
 - Dover Tap (6 mile section of A20 leading to Dover)
 - Brock M20 junctions 8-9 coast bound
 - Brock Manston
 - Tap A256 (A256 dual carriageway from Manston to Dover)
 - Brock M26 (coast bound and then London bound)





Op Fennel – what has been learnt?

- Op Brock / Manston fully tested March / April 2019
- Biggest issue in implementation of OP Brock was compliance DFT / HE currently working on this.
- Page 7
- Looking at ways to improve traffic flow through contraflow variable speed limits and more cameras
- Border readiness checks HMRC working on locations outside of Kent to minimise disruption within Kent (only needed if no deal)



Questions?



PARISH COUNCILS BRIEFING

OTTERPOOL PARK

James Farrar (Case Officer - Local Planning Authority)



Minute Item 5

HEADLINE POINTS

- Consultation ran between Monday 18 March 2019 and 10 June 2019
- All documents will continue to be available on website and LPA will continue to accept comments
- 165 comments made in total so far
- LPA continuing to review and analyse all comments and feeding back to applicant
- Governance arrangements separate the roles of the promoter and the LPA
- A summary of key issues and LPA analysis will be made available online

www.folkestone-hythe.gov.uk/otterpoolpark



Otterpool Park Planning Application

Consultation Responses Summary

Consultation letters

- 2,028 consultation letters sent to F&HDC residents
- 487 consultation letters sent to ABC residents

Neighbour responses

Total numbers received as of 11 July 2019:

165 objection comments- location of responses

- 30 Lympne
- 19 Hythe
- 14 Sellindge
- 10 Aldington/Ashford
- 5 Stanford
- 2 Monks Horton

Other organisation comments:

• 9 comments

Parish & Town Councils

- Representations received from:
 - Sellindge PC
 - Stanford PC
 - Burmarsh PC
 - Brabourne PC (ABC)
 - Smeeth PC (ABC)
 - Saltwood PC
 - Postling PC
 - Aldington & Bonnington Parish Council (ABC)
 - Lymnpe PC
 - Folkestone Town Council (no comments)
 - Hythe Town Council

Other consultees

Statutory & other consultees

- Historic England
- AONB Unit
- Natural England
- Independent Place Panel
- Environment Agency

LPA liaison with KCC

- Ongoing liaison with Kent County Council regarding
 - waste & minerals
 - biodiversity
 - energy
 - education
 - transport
 - social and community infrastructure

Key themes

Key Issues

- Time to respond and **complexity / volume** of information
- Housing numbers required across plan period
- The overall **quantum** of housing and the figure of 10,000 homes across the masterplan area
- **Community Facilities** cross-boundary impacts, timing of delivery
- Transport Assessment highways impacts, bus services and walking/cycling provision
- Water supply and usage water stress & climate change
- Wastewater treatment
- Health care provision including capacity and timing of provision
- Housing affordability and overall quantum of affordable housing
- Density of housing and visual impact
- Drainage impacts
- **Construction** impacts

Planning Application Review

| | Application Documents FOR APPROVAL | |
|----------------------------------|--|--|
| 1. | Parameter Plans for approval (includes application red | |
| | line boundary plan) | |
| 2. | Phasing Plans for approval | |
| 3. | Urban Design & Landscape Guidelines (for approval) | |
| 4. | Development Specification | |
| 5. | Environmental Statement | |
| | | |
| | | |
| External technical advice to LPA | | |

• Drainage/water

- Legal advice
- Heritage advice
- Economic development / retail
- Green Infrastructure
- Environmental Statement

| | IN SUPPORT INCLUDING STRATEGIES |
|-----|---|
| 6. | Sustainability Statement |
| 7. | Health Impact Assessment |
| 8. | Minerals Assessment |
| 9. | Outline Site Waste Management Plan |
| 10. | Planning and Delivery Statement |
| 11. | Framework Travel Plan |
| 12. | Flood Risk Assessment and Surface Water Drainage Strategy |
| 13. | Outline Water Cycle Study |
| 14. | Governance Strategy |
| 15. | Utilities Delivery Strategy |
| 16. | Housing Strategy |
| 17. | Statement of Community Involvement |
| 18. | Community Facilities Delivery Statement |
| 19. | Economic Strategy |
| 20. | Retail Impact Assessment |
| 21. | Arts and Culture Strategy |
| 22. | Energy Strategy |

LPA Planning Application Review

The planning application is expected to conform to policies in the CSLPR.

| Policy Aspect | | |
|---|--|--|
| Principle of Development | | |
| Policy SS6 New Homes | | |
| Policy SS6 Self build and custom build | | |
| Policy SS6 Employment development | | |
| Policy SS6 Community and educational facilities | | |
| | | |
| Policy SS7 Place Shaping Principles – landscape-led | | |
| Vibrant town centre | | |
| Village neighbourhoods | | |
| Townscape | | |
| Heritage assets | | |
| Sustainable access and movement | | |
| | | |
| Policy SS8 Sustainable and Healthy New Town - sustainable | | |
| Healthy new town | | |
| | | |
| Policy SS9 – Infrastructure, delivery and management – | | |
| Delivery of infrastructure | | |
| Smart town | | |
| Long-term management and governance | | |



Otterpool Park LPA Strategic Review of material

Submitted Material

Securing Design Quality

Governance & procedures

Programme & milestones

| Two stage feedback to application - initia | focus on |
|--|----------|
| approval documents | |

- Requires an approach to retain flexibility to deal with long term changes/uncertainties but provide sufficient clarity that significant environmental effects have been assessed
- Spatial vision and set of Spatial Principles / Guidelines to secure quality design outcomes
- Green Infrastructure, biodiversity and visual impact
- Securing design quality three-tier approach
- Governance and long-term stewardship
- Cultural Heritage and Archaeology
- Housing affordable housing
- Economic development, retail and local centres
- Sustainability (waste, water and energy)
- Community infrastructure
- Air quality, noise and contaminated land
- Implementation and monitoring

Otterpool Park Planning Application Review of material: key messages

Submitted Material

Securing Design Quality

Governance & procedures

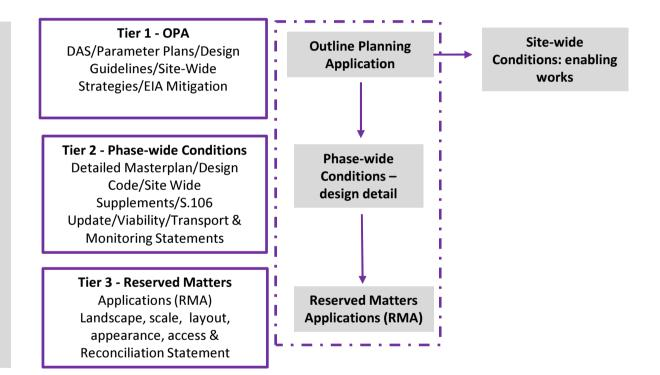
Programme & <u>mile</u>stones

- Thematic (technical) working groups to work through detailed issues
- Relationship to planning policy development & influence – Core Strategy Review
- Reviewing programme to consider sequencing of work/stages
- Create a feedback loop between design strategy work and revisions to parameters

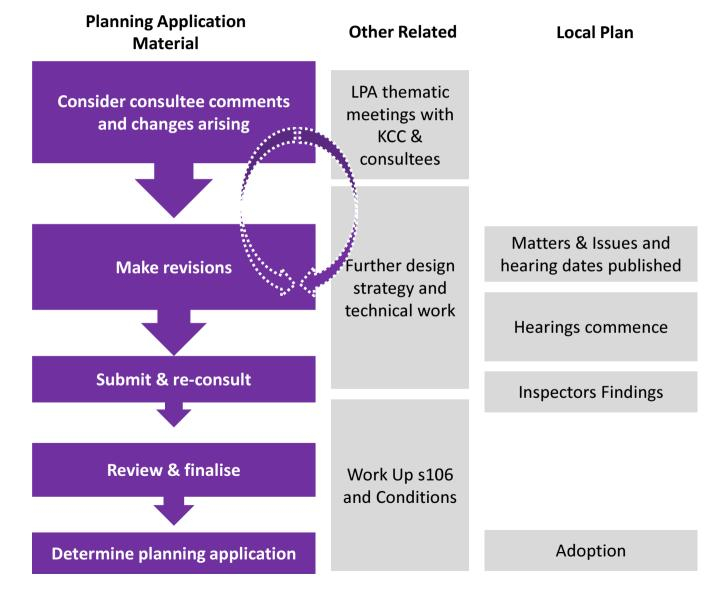
OP Planning Application Three Tier

Principles

- Right level of information at the right stage in the process
- Further detailed masterplanning & Design Code at 'middle tier'
- Work through detail efficiently
- Sound basis for future monitoring
- Design control & when detail will arrive



OP Planning Application Programme & Milestones



OP Planning Application Next Steps

Approach

- Provide feedback to applicant taking into account comments from all stakeholders continued liaison
- Work with applicant on addressing key issues
- Establish revised programme/milestones, with a schedule of meetings & associated sequencing of how issues will be considered

Approval documents

- Review documents
- Agree any revisions

Outline Planning Application

- Evolve documents to provide greater clarity & confidence that quality outcomes will be achieved.
- Revise Environmental Impact Assessment
- Work on reviewing Supporting Strategy documents to make them 'living' documents

Conditions & S106

 Begin to pull together scope and nature of necessary conditions (related to discussions on how much can addressed as part of amendments to the OPA).

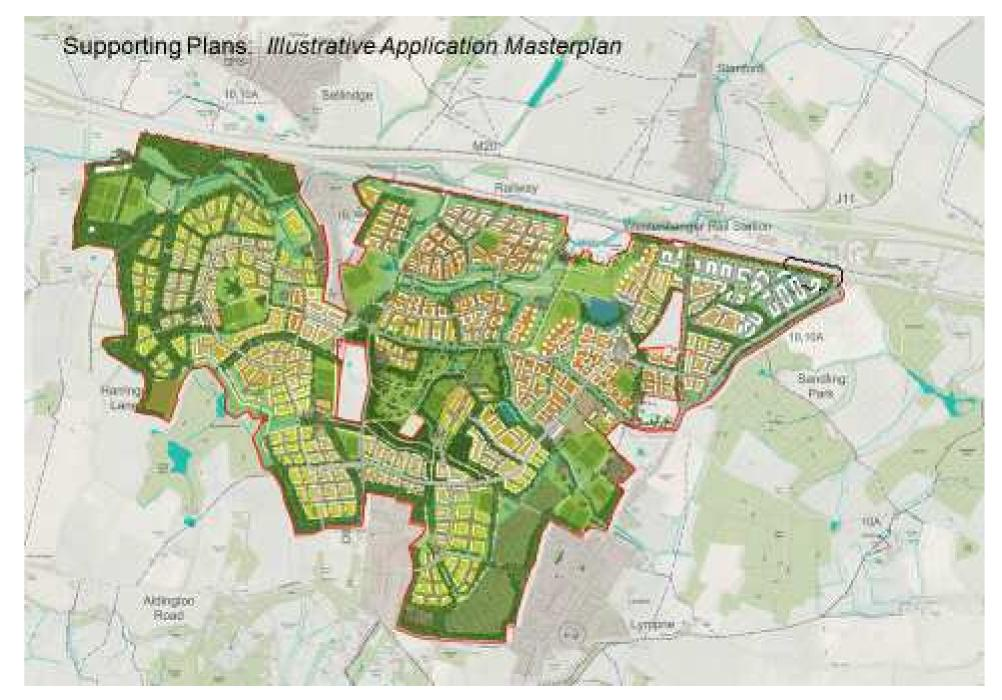
Questions and Clarifications

www.folkestone-hythe.gov.uk/otterpoolpark

LPA Email – <u>Otterpool.applications@folkestone-hythe.gov.uk</u>

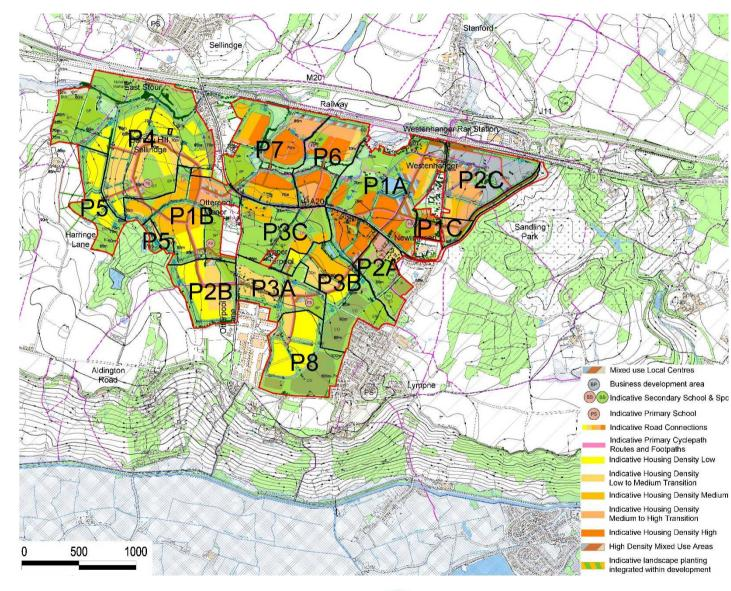






phasing

ARCADIS Design & Consultancy for natural and built assets



Quod Quod

Approx Development Total 8,500 homes 200 ha housing 40 per/ha net density 28 per/ha gross density 28 % Flats, 72 % houses 8000 approx. employed 155,000 m2 non residential 35ha non residential(ex.sch) 35 ha road & infrastructure 270 ha total dev 290ha green infrastructure 50% green infrastructure 20 ha retained farmland

580 ha total development



Garden Settlement – Proposed site allocation



Policy SS6 - Garden Settlement North Downs - Indicative Strategy





Broad Location - Sellindge



Policy CSD9 - Sellindge Strategy



Employment (B1) New Community Facilities Phase 1 Housing Phase 2 Housing Existing Primary School Expansion of Primary School PPLP Allocations Existing Built Areas

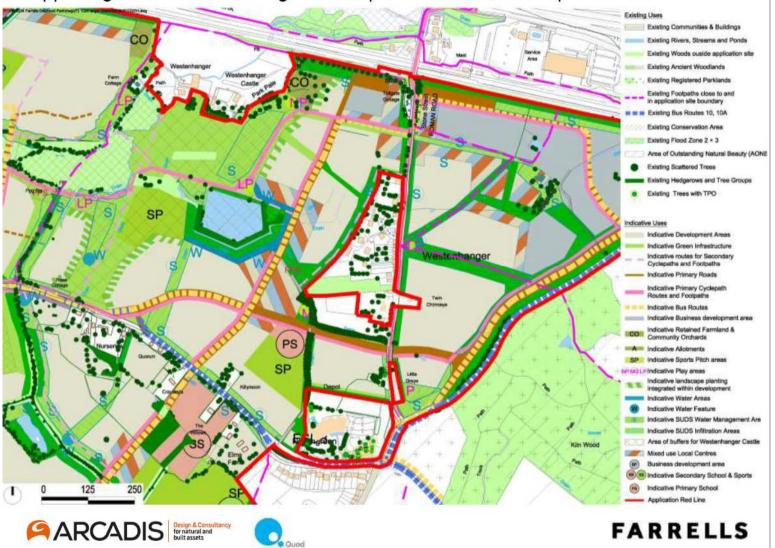
Improved Connectivity
 New Cycle/Pedestrian links to Station
 Landscaping
 Village Green



HOUSING NUMBERS

- NPPF new national methodology for calculating housing supply published in February 2019.
- Our requirement up from 633 new homes a year to 676 and now 738.
- A total of 13,284 over the plan period to 2037.





Supporting Plans: Westenhanger castle park and town centre parameters

Wooded Country Park – Integrated Geological SSSI

Key Design Principles

Linked to the Town Park, touted via historic access to Westerhanger Castle, a new. Country Park will be situated on the higher land adjacent Otterpool Manor and Upper. Otterpool Parm.

The park will reference the historic setting and agricultural use of the 'Otterpools', as well as the historic woodland landscape and nearby anolent woodland. It will incorporate the geological 2501, to be entranced as a feature of research, educational and amenity value.

The Country Park will be designed to provide a country estate feel with sweeping views, large specimen tree planting, woodland and open grassland. To contain trails for waiking, running and cycling. Strong connections to be made into the surrounding communities, with an active regise zone' incorporated. Views out to the wider landscape Including the AONB escarpment

Landscape Character

Existing levels, trees and hedgerows to be retained. Hedgerows and trees to frame open views to the rural and urban landscape.





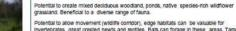




Precedent images







Habitat/Biodiversity Benefits

Potential to allow movement (wildlife corridor), edge habitats can be valuable for invertebrates, great created newts and reptiles. Bats can forage in these areas. Targeled planting can support notable or valuable plant species.

GI Functions/Benefits

Environmental awareness, enjoyment of nature, education, health and wellbeing, water management, biodiversity, active and passive recreation, amenity, microcitmate resilience, landscape character, citmate change resilience, community cohesion, local detectorement.

FARRELLS

Country park sketch



Wooded Country Park – Integrated Geological SSSI



Quod

ARCADIS Design & Consultancy for natural and built assets Private Plots SSSI Boundary SSSI Geologicial Feature

Site of Roman Villa (extent TBC) Footpath / Cycleway Mountain Bike Trail Direction of Building Frontages Post and Rail Fence

FARRELLS

